APPLICATION – MAP ZONE CHANGE

(This box for office use only) Date proposal received:

(\$225 + \$.90/word of legal

CASE NUMBER

Fee collected: \$ *description*) Proposal Determined to be Complete:

PETITIONER INFORMATION			
Name	Phone		
Magnum Holdings, LLC	801-993-7001		
Address Other Phone			
3165 East Millrock Drive			
Suite 330			
City, State, Zip	e-mail		
Holladay, Utah 84121	tjames@westernenergyhub.com		

(Additional names and addresses should be listed on a separate paper and attached)

MAP ZONE CHANGE APPLICATION

Use Code for Proposed Use: 4823 (486210 NAIC)

CUP Required?: Yes

Natural or manufactured gas storage and distribution

PROJECT DESCRIPTION

Description of Proposed Project:

The Magnum Energy Western Energy Hub involves the construction and operation of a largescale salt cavern storage facility and its associated industries. See Exhibit A, "Project Description" attached hereto, for additional detail.

PROPERTY and VICINITY DESCRIPTION					
See Exhibit B, "Legal Description of Property" attached hereto)					
Parcel Number Property Size (in acres) Existing Zoning District					
See Exhibit B	1,960.35	Range and Forest			
	Agriculture 20				
Serial Number	Number of Parcels	Proposed Zoning District			
See Exhibit B	8	Heavy Industrial			
County Address and/or General Location of Property					
The Property is located south and west of the Magnum NGLs Storage Facility and the					
Intermountain Power Agency (IPA) power plant at the intersection of Brush Wellman and Jones					
Roads, approximately 10 miles north of Delta.					

SUBMITTAL REQUIREMENTS		
	One original which must contain an original signature of the owner/applicant.	
Application	one original when must contain an original signature of the owner/applicant.	
Site Plan	 One copy of the site plan drawn to scale and of sufficient size to portray the necessary detail but <u>no larger</u> than 11" x 17". The site plan should include: 1. North point, scale, and date. 2. Property lines with dimensions, adjoining streets, rights-of-way, and any easements. 3. Boundaries and dimensions of all existing and proposed structures in relation to the site. 4. Curb, gutter, sidewalk, driveways, parking and loading area, if applicable 5. Landscaped areas. 6. Elevations of structures and signs and detailed drawings when appropriate. 7. Any notes or explanations which should include the total square footage of all uses, including landscaping and parking. See Exhibit C "Site Plan" attached hereto. 	
Fees	A non-refundable administrative fee in the amount of \$225.00 plus \$.80 per word (eighty cents per word for publication of the required public hearing notices must accompany this application.)	
Plat Map(s)	County Recorder's property plat (s) showing all the subject property clearly marked and all adjoining properties within 1000 feet of the subject property. This can be obtained from the County Recorder's office in Fillmore. See Exhibit D, "Plat Map" attached hereto.	
Checklist	Please refer to the attached Submittal Checklist for further information.	
Signatures	Obtain the approval and signatures of the following agencies in the space provided: Millard County Sheriff; Millard County Road Department or Utah Department of transportation (whichever is the applicable access to the property); Central Utah Regional Board of Health; Millard County Fire District; Millard County Building Department	

Upon compliance with certain procedures as set forth in Title 10 Chapter 3 Section 4 of the Millard County Code requires a recommendation by the Millard County Planning Commission, and is subject to approval by the Millard County Board of Commissioners. The following checklist, when completed, will assist the petitioner with compiling some of the necessary information required for processing the petition through Planning Commission and the Board of County Commissioners. Partial completion or total omission of any requirement listed below may cause the application to be rejected or delayed.

LEGAL DESCRIPTION

A legal description can generally be obtained from the deed, or from the County Recorder's office. Please attach an <u>accurate and complete description</u> on a suitably titled addendum sheet. Please be aware that the description taken from your tax notice is often abbreviated or incomplete. If this application is for an area of land that is a portion of a parcel or otherwise different from the complete legal description, you must provide a legal description of the proposed zone change area.

(See Exhibit B, "Legal Description" attached hereto)

PERMISSION

Written permission from any lien holders, mortgage companies, property owners (if different than the applicant) or anyone having a material interest in the property.

NAMES AND ADDRESSES

A list of the names <u>and the mailing addresses</u> for owners of property within 1,000 feet from the outer boundaries of the subject property. Addresses may be obtained at the County Assessor's office in Fillmore.

2

(See Exhibit E, "Neighboring Landowners" attached hereto)

THE PROJECT

On a separate sheet of paper, please describe the overall scope of the project and what you plan to do should the zone change take place. Describe how the change will be in meet the objectives of the *General Plan* in its current and amended forms and how the change will correct an obvious error or be in the best interest of the County.

It is required to specifically address the following:

- a) The need for the zone change.
- b) The impact (present and future) on surrounding areas, developed and undeveloped.
- c) The distance to business centers, employment centers, and community facilities, including schools, parks, churches, etc.
- d) Access to area traffic patterns.
- e) Accessibility of utilities.
- f) The impact on county facilities such as: water, sanitation, fire, parks, police, traffic and schools.

(See Exhibit A, "Project Description" attached hereto)

EXHIBITS: Exhibit A, Project Description Exhibit B, Legal Description of Property Exhibit C, Site Plan Exhibit D, Plat Maps Exhibit E, Neighboring Landowners Exhibit F, Existing Zoning

□ <u>SIGNATURES</u>

SIGNATURES REQUIRED FOR THE ZONE CHANGE APPLICATION

	rsection of Brush Wellman and Jones Roads punty address or brief description
□The Millard County Sheriff's Office, 765 S Hwy 99, Ste 1, F regarding the above proposed non plat subdivision project. O	
Robert A. Dekker, Sheriff Phone: 435 743-5302 Fax: 435 743-6324	Date
□ The Millard County Road Department, 1000 W 1000 N, PO the information regarding the above proposed non plat subdiv impacts will be:	
Thayne Henrie, Road Superintendent Phone: 435 864-2467 Fax: 435 864-2558 or Keith Meinhardt, UDOT 435 864-2196 Fax: 435	Date
□ The Central Utah Board of Health, 428 E Topaz, Delta, UT above proposed non plat subdivision project. Our review cond	
Wade Tolbert, Health Inspector Phone: 435 864-3612 or 435 743-5723 Fax: Same as above for both	Date
□The Millard County Fire Warden765 S Hwy 99, Ste. 1, Fillm the above proposed non plat subdivision project. Our review	
Howard Allred, Fire Warden Phone 435 743-5302 Fax: 435 743-6324	Date
□The Millard County Building Department, 71 S 200 W, PO E information regarding the above proposed non plat subdivision impacts will be:	
Derrell Owens, Building Official Phone: 435 864-1400 Fax: 435 864-1404	Date

914797.3

AUTHORIZATION SIGNATURES				
ONLY THE OWNER OF THE PROP	ERTY OR AN	AUTHORIZED AGENT MAY FILE AN APPLICATION		
I, the Owner/Agent agree to indemnify and hold harmless Millard County and its agents, officers and employees from any claim, action or proceeding against the Owner/Agent's project.				
I certify, under penalty of perjury, that I am (check one):			
X Legal property owner includes partner, trustee, grantor, or corporate officer) of the property(s) involved in this application, and that the foregoing application statements are true and correct				
X Legal agent (attach proof of the owner's consent to the application of the property(s) involved in this application and have been authorized to file on their behalf, and that the foregoing application statements are true and correct.				
Print Name Magnum Holdings, LLC Signature Date: Date:				
Print Name	Signature	Date:		
Print Name Date:				
Print Name Date:				
Print Name	_ Signature	Date:		
Print Name	Signature	Date:		

If signatory is not the owner of record, the attached "Owner/Agent Agreement" must be signed and notarized.

1	Millard County Planning Departme	nt Office Use Only		
Current Zoning District	Land Use #			
Proposed Zoning	Land Use Descr	iption:		
Planning Commission R	Planning Commission Recommendation			
□ Favorable Recommendation	n 🛛 Unfavorable Recommendation	Date of Action		
Board of County Commissioners Action				
□Approved	□Denied	Date of Action		
Zoning Map Updated By	/:	Date of Action		

OWNER / AGENT AGREEMENT

The undersigned is (are) the owner(s) of record of the property identified by the Millard County Assessor's account number (see Exhibit B), Located at the intersection of Brush Wellman and Jones Roads in Millard County, Utah. The undersigned hereby give(s) consent and approval to Magnum Holdings, LLC to act on its behalf as its agent to proceed with an application for a zone change on the property referenced herein. This agreement authorizes the agent to act on the owner's behalf for the application through the final approval of the requested zoning change. *Date or specific phase*

School and Institution	I Trust Lands Administration
Owner of Record	Date
Name	Title
STATE OF UTAH COUNTY OF MILLAR))§))
	ily, 2014, before me, the undersigned, a Notary Public in and for the State of and sworn, personally appeared:
acknowledged to me to voluntary act and deed	lividual(s) described in and who executed the foregoing instrument, and at he/she/they signed and sealed the said instrument, as his/her/their free and for the uses and purposes therein mentioned, and on oath stated the he/she/they o execute said instrument.
WITNESS MY HAND , CERTIFICATE ABOVI	ND OFFICIAL SEAL, HERETO AFFIXED THE DAY AND YEAR IN THIS WRITTEN.
	Notary Public in and for the State of Utah
	Residing at
	My appointment expires:

Project Description

I. <u>Project Scope/Overview</u>

The 1,960.35-acre area proposed for rezoning is a combination of lands owned and leased by Magnum Holdings, LLC. The leased lands are owned by the State of Utah and managed by the School and Institutional Trust Lands Administration (SITLA). The area is located west of the Intermountain Power Project and west and south of the recently developed Magnum NGLs Storage Facility. The currently proposed area, in conjunction with an 2702.09-acre area previously rezoned to support the development of the Magnum Gas Storage and NGLs Projects, is intended to support the development of the Western Energy Hub by Magnum Holdings, LLC and its affiliates, collectively referred to herein as "Magnum". Development of the Western Energy Hub will involve the construction and operation of energy storage, distribution and generation facilities as well as brine processing and distribution facilities. As part of this development, Magnum has already constructed and placed into operations the Magnum NGLs Storage Facility. Rezoning these additional surrounding lands will facilitate Magnum's development of future Western Energy Hub facilities.

The development of the Western Energy Hub is centered over a large, natural salt deposit situated approximately 3,000 feet below the ground surface. The salt deposit is over three miles in diameter and over a mile thick. Geomechanical studies completed by industry experts indicate that the size and character of the salt deposit can support the construction of over 100 storage caverns. Magnum intends to develop discrete facilities that can store, distribute and generate specific energy products in purposebuilt salt caverns that have been constructed within the salt deposit. The storage caverns will be constructed using standard solution mining technology. The process of solution mining also creates brine as a by-product, thereby generating a secondary development opportunity for Magnum of brine processing and distribution.

The initial phase of the Western Energy Hub development was the construction of the Magnum NGLs Storage Facility. This facility has two operating salt storage caverns, a 152-acre brine evaporation pond, and truck and rail loading and transfer facility. The current aggregate capacity of the facility is 1.85 million barrels of propane and butane storage. Magnum intends to increase the aggregate capacity of the facility through time to accommodate market interest and storage demands.

The next phases of the Western Energy Hub development will include the construction of the fully permitted Magnum Gas Storage Project. This facility is comprised of four salt storage caverns with an aggregate capacity of 54 billion cubic feet, two 152-acre brine evaporation ponds, an associated compressor station and utilities, and a 36-inch header pipeline that will be interconnected to the interstate pipeline system. Future projects will also include the construction of Magnum CAES to store and dispatch compressed air as well as Magnum Power and Magnum Salt. Ultimately, the commercial market will dictate the schedule for each facilities construction and development.

8

914797.3

II. The Project is Consistent With the General Plan

The Project is consistent with the General Plan of Millard County (the "General Plan") in the following ways:

a. <u>Expansion of Industrial Land Uses</u>. The Land Use Element of the General Plan states: "Millard County supports the expansion of industrial land uses under the existing land use regulations. These regulations are designed to allow industrial uses along major transportation corridors and in close proximity to natural resources in a manner sensitive to environmental and adjacent land uses." The uses proposed by the Project will "expand industrial land uses" in an area west and south of and adjacent to the existing "industrial" facilities comprising of the Magnum NGLs Storage Facility and the IPA power plant. The Magnum NGLs Storage Facility is located at the intersection of "two major transportation corridors"—Jones and Brush Wellman Roads. The Magnum NGLs Storage Facility is located "in close proximity to natural resources," being situated above a salt structure. The federal, state and local permitting processes required extensive analyses and mitigation of potential environmental impacts prior to the commencement of the Magnum Gas Storage and Magnum NGLs Storage Projects. The only "adjacent land uses" (other than limited cattle grazing) are the now existing Magnum NGLs Storage Facility, the IPA power plant and the Delta Egg Farm. There are no existing residences or agricultural operations on or within 1,000 feet of the area proposed for rezoning.

b. <u>Positively Impact the Economic Well-Being of County Residents</u>. The General Plan further recognizes that responsible development can positively impact "the economic and social wellbeing of County residents." For example, the "Economic Development" section of the General Plan states that "[t]he County will continue efforts to strengthen their existing position and will encourage economic growth that is compatible with the County's character and lifestyle."

The Project will create new, well-paying jobs for Millard County residents. The Magnum NGLs Storage Facility currently has 12 local employees that are earning living wages competitive with the other industrial businesses in Millard County. The majority of the Magnum NGLs Storage Facility workforce was recruited and hired from Millard County. Magnum also anticipated that the majority of the workforce for each new facility constructed will be hired from Millard and adjacent Counties. The nature of these jobs and the work location will be similar to those currently offered at the Magnum NGLs Storage Facility.

As seen by the construction of the Magnum NGLs Storage Facility, in addition to bolstering the economy through employment, future Magnum facility construction and operation will benefit local businesses, particularly restaurants and motels, through the influx of workers and contractors who purchase local goods and services. Other than specialty equipment requiring off-site fabrication, materials and services will be purchased locally if available at competitive prices.

The combination of sales, property and income taxes generated from the Magnum NGLs Facility and future Magnum facilities are likewise expected to have a significant positive impact in supporting local and state government services and reducing the pressure to increase property tax rates to meet budget needs. Similarly, the long-term lease arrangement with SITLA will provide significant revenues to the School Trust Fund for the benefit of students at all levels.

c. <u>Consistent with the County's Community Lifestyle and Character</u>. The first goal

identified in the General Plan is enhancing the County's "community lifestyle and character." A key part of the County's community lifestyle is the "rural character" and "small town atmosphere" of the County. The area proposed for rezoning is located on land that has been earmarked by both SITLA and Millard County for industrial development. It is largely unpopulated and comparatively remote (approximately one mile from the nearest noise sensitive area—the Delta Egg Farm). Bordered by the Magnum NGLs Storage Facility and the IPA power plant, the land has historically only been used for livestock grazing in the springtime weeks each year. The location is therefore near enough to residential areas to facilitate convenient access by Project employees, yet far enough to minimize any impact on the community lifestyle and small town character of the County.

d. <u>Does not Threaten Any Current or Foreseeable Agricultural Activity</u>. The General Plan also calls for the preservation of prime agricultural land. The Farmland Protection Policy Act has defined "prime farmland" as "land that has the best combination of physical and chemical characteristics for producing food, feed, fiber, forage, oilseed, and other agricultural crops." "Farmland of statewide importance" is defined as "farmland, other than prime or unique farmland, that is of statewide importance for the production for food feed, fiber, forage, or oilseed crops, as determined by the appropriate state."

The historical use of the area proposed for rezoning has been limited to spring-time cattle grazing. Because of the comparatively high alkalinity and shallow depth of the surface soils, none of the land is currently used for agricultural purposes and no agricultural use has been proposed for the "foreseeable" future.

e. <u>Responsible Use of the County's Natural Resources</u>. The General Plan further supports "the responsible use and development of [the County's natural] resources and associated industries and businesses." The construction and operation of the Magnum NGLs Storage Facility has shown an economically feasible way to utilize the unique salt deposit in a manner that is safe, minimizes environmental impacts, and is consistent with the County's General Plan and the County's rural, small town lifestyle. Magnum intends to construct and operate future facilities in a similar fashion.

III. <u>The Zoning Change is in the Best Interest of the County</u>

The area proposed for rezoning is currently zoned Range and Forest and AG-20. Although natural gas storage is expressly identified as a permitted conditional use in an AG-20 zone, the character of the Project is primarily "industrial."

As previously discussed, the area proposed for rezoning is not, and is not currently proposed to be part of a "viable agricultural operating unit" or grazing, the primary characteristics of land zoned Range and Forest and AG-20. The land surrounding the Storage Site consists mostly of undeveloped scrubland that is similarly unsuitable for farming activities. The Project proposed for rezoning is adjacent to over 6,500 acres of Heavy Industrial Zone. Expanding this existing Heavy Industrial Zone to include the Project area would consolidate industrial uses in a contiguous area without adversely affecting any existing or foreseeable agricultural uses.

IV. <u>The Need for the Zone Change</u>

The zone change from Range and Forest and AG 20 to Heavy Industrial is needed to fully maximize the natural resources that will support the development of the Western Energy Hub and any associated businesses. Section 10-6-8 of the County Ordinance states that "heavy industrial zoning will be granted

only when in proximity to other compatible . . . heavy industrial uses, or where a specific site provides natural resources such as unique geologic structures . . . or other such resources specific to the site." The area proposed for rezoning is adjacent to an established heavy industrial zone consisting of IPA power plant, the Magnum NGLs Storage Facility, and the permitted Magnum Natural Gas Storage Project.

As stated previously, both SITLA and Millard County officials have expressed support in expanding industrial uses in this area. Planning efforts by SITLA and Millard County have been ongoing since 2008 to develop the IPA Block as an "Industrial Complex." At that time, SITLA held an IPA Block preplanning meeting and included leaders from SITLA, Millard County, Delta Area Cattlemen, Delta City, Delta Area Chamber of Commerce, the IPA power plant, and professional Property Development. Since that time, Magnum worked cooperatively with Millard County and SITLA to obtain the necessary federal, state and local construction and operation permits and authorizations for the Magnum NGLs Storage and Gas Storage Projects.

A zoning change from Range and Forest and AG-20 to Heavy Industrial will help "encourage the best and most efficient use of the land"- a stated aspiration of the General Plan, through "reclassification of areas incompatible with adjacent zones/uses."

V. Impact of the Zone Change on Surrounding Areas, Developed and Undeveloped

The proposed area for rezoning is located approximately 10 miles north of Delta. It is surrounded by desert scrub land that has historically been used for livestock grazing. Both the IPA power plant and Magnum NGLs Storage Facility are located to the east and north. The Delta Egg Farm is located one mile to the west and the nearest residence or commercial area is approximately two miles away in Sugarville. Magnum is not aware of any planned residential or commercial developments in Millard County near the proposed area for rezoning.

During the development of the Magnum Gas Storage and Magnum NGLs Storage Projects in 2009-2013, Magnum completed numerous environmental studies and to satisfy federal, state and local regulatory requirements. These studies included the completion of an Environmental Assessment (EA) to satisfy the rigorous federal requirements of the National Environmental Policy Act of 1969 (NEPA). The EA analyzed the potential impacts to environmental resources in the vicinity of the Magnum Gas Storage Project that is within the Western Energy Hub development area. In November of 2010, the Federal Energy Regulatory Commission (FERC) concluded that the Magnum Gas Storage Project would not significantly affect the quality of the human environment. Millard County participated as a cooperating agency during the EA and adopted the findings as part of the Conditional Use Permit process.

The following environmental resources were analyzed during the environmental assessment:

- Geology
- Mineral Resources
- Soils
- Surface Water
- Groundwater
- Vegetation Protected Species
- Wildlife
- Land Use
- Visual Resources

Last updated: 8/21/2014 Map Zone Change Application Website www.millardcounty.org

- Cultural Resources
- Socioeconomics and Transportation
- Air Quality
- Noise
- Reliability and Safety

In addition to the EA process, Magnum worked cooperatively with SITLA and Millard County to define specific state and local requirements for both the Magnum Gas Storage and Magnum NGLs Storage Projects. These requirements include plans for vegetation reclamation success, road maintenance, site security, and emergency management and safety. Magnum implemented these plans for the construction and operation of the Magnum NGLs Storage Facility and Magnum will continue to maintain the principals of these plans during the future development of Western Energy Hub facilities.

VI. <u>The Distance to Business Centers, Employment Centers, and Community Facilities,</u> <u>Including Schools, Parks, Churches, Etc.</u>

The nearest business centers, employment centers, and community facilities including schools, parks, and churches are primarily located in Delta approximately 10 miles south of the proposed area. These types of centers and facilities may also be located in the nearby towns. The distances from the proposed area to the nearby towns are as follows:

Sugarville	2 Miles
Sutherland	6 Miles
Lynndyl	10 Miles
Leamington	15 Miles
Oak City	14 Miles
Hinkley	11 Miles

VII. <u>Access to Area Traffic Patterns</u>

Interstate-15 (I-15) is located approximately 26 miles from the proposed area to be rezoned and there are two highways that provide direct access from I-15. State Highway 132 connects to I-15 at Nephi, Utah and to U.S. Highway 6 north of Lynndyl, Utah, providing the most direct route to the area from Salt Lake City. Highway 6 also connects to I-15 further to the north near Santaquin, Utah. Highway 6 is the main route to Delta, Utah. This route also provides access to Great Basin National Park and Ely, Nevada.

From U.S. Highway 6, the area is directly accessed from the Brush Wellman Road, located approximately 11.5 miles west of Lynndyl, Utah. Brush Wellman Road primarily provides access to the IPA power plant and experiences peaks in vehicular traffic during commuting hours. Brush Wellman Road extends northwest beyond the IPA power plant, providing access to Delta Egg Farms and ultimately Fish Springs National Wildlife Refuge. Brush Wellman Road is paved and maintained by the State and Millard County before becoming a BLM road. Jones Road, which is also paved and maintained by Millard County, turns south off of Brush Wellman Road and bisects the proposed area to be rezoned.

The proposed area to be rezoned is not expected to add significantly to cumulative impacts to transportation and no public roads would be permanently impacted by area development. During construction, there will be an influx of construction workers and the delivery of construction equipment

12

and materials to the area. While marginally increased levels of traffic to and from the area would contribute to local traffic volumes and may result in impacts to transportation; however those impacts would not be significant.

VIII. Accessibility of Utilities

Magnum has no plans to utilize County utilities. Electrical utilities in support of the Western Energy Hub facility development will be provided by Rocky Mountain Power and water requirements and sanitation services will be met through the use of on-site private facilities.

IX. Impact on County Facilities Such as: Water, Sanitation, Fire, Parks, Police, Traffic, and Schools

Negative impacts were not experienced to County facilities during the construction of the Magnum NGLs Storage Facility. As noted above, electric, water and sanitation requirements will be met by local utility and private facilities or a third-party potable water service. In addition, the majority of the construction workforce would already be living in the three-county area, effectively limiting any significant impacts on local schools.

It is anticipated that future Magnum facility developments could have a limited impact on local facilities and services such as utilities, police, fire, and medical services. These demands may include increased demand for vehicle load and width permits, local police assistance to facilitate traffic flow at road crossings, and emergency medical assistance for construction related injuries. With that said, Millard County does have adequate safety and emergency response services in the vicinity to absorb a potential increase in demand by the temporary construction workforce and permanent operations workforce. To ensure minimal impacts, Magnum would work with local services to coordinate effective emergency responses pursuant to Utah Department of Transportation requirements.

Exhibit B

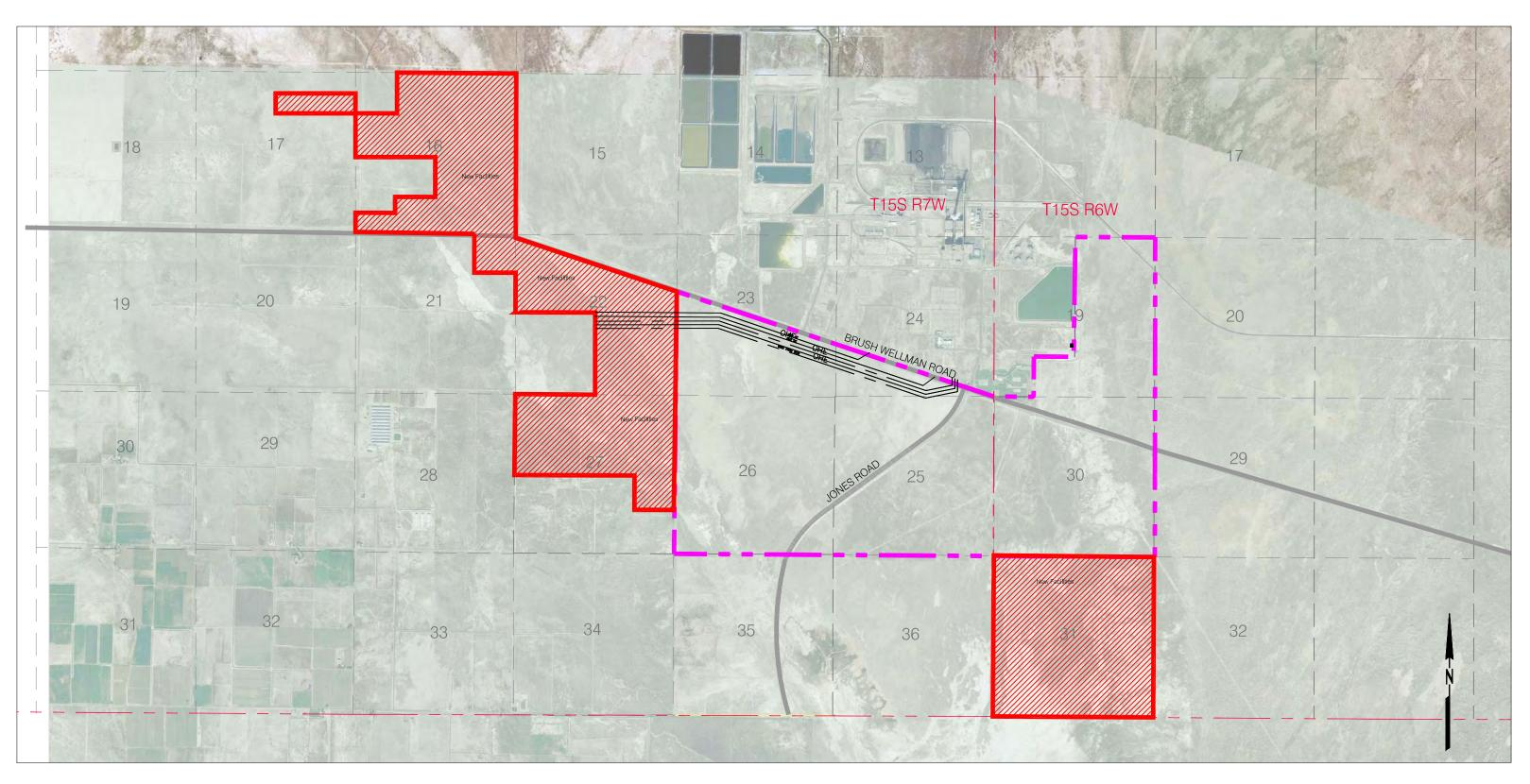
Legal Description of Property

Owner	Parcel #	Acreage	Legal Description
Magnum Holdings, LLC	168220-DO-2598-1	200	Township 15 South, Range 7 West, S.L.B. & M. Section 27: NW1/4, NW1/4, W1/2 W½NE1/4 NW1/4,
Magnum Holdings, LLC	57084-DO-2598	160	Township 15 South, Range 7 West, S.L.B. & M. Section 27: E1/2 E1/2 W1/2NE1/4, E1/2 W1/2NE1/4, E1/2NE1/4, NE1/4SE1/4 E1/2
Magnum Holdings, LLC	MA 2579-2	20	Township 15 South, Range 7 West, S.L.B. Subscription 16: S1/2SW1/4SW1/4 Subscription 16: Subscription 16: Subscription Subscrite
Magnum Holdings, LLC	MA 2581-A	40	Township 15 South, Range 7 West, S.L.B. & M. Section 17: S1/2N½NE1/4
State of Utah	NA	480	Township 15 South, Range 7 West, S.L.B. & M. Section 16: E1/2,
State of Utah	NA	40	Township 15 South, Range 7 West, S.L.B. & M. Section 21: NE1/4 NE1/4
State of Utah	NA	381.26	Township 15 South, Range 7 West, S.L.B. & M. Section 22: Lots 3(.65), 5(22.21), 7(34.95), 8(35.45) SW1/4 NE1/4, S1/2NW1/4, SE1/4 SE1/4 SE1/4
State of Utah	NA	639.09	Township 15 South, Range 6 West, S.L.B. & M. Section 31: ALL
TOTAL		1,960.35	


Exhibit C

Site Plan

(see attached)



Magnum Heavy Industrial (HI) Rezoning - Exhibit C Site Plan






REZONING BOUNDARY

= 1,960.35 ACRES



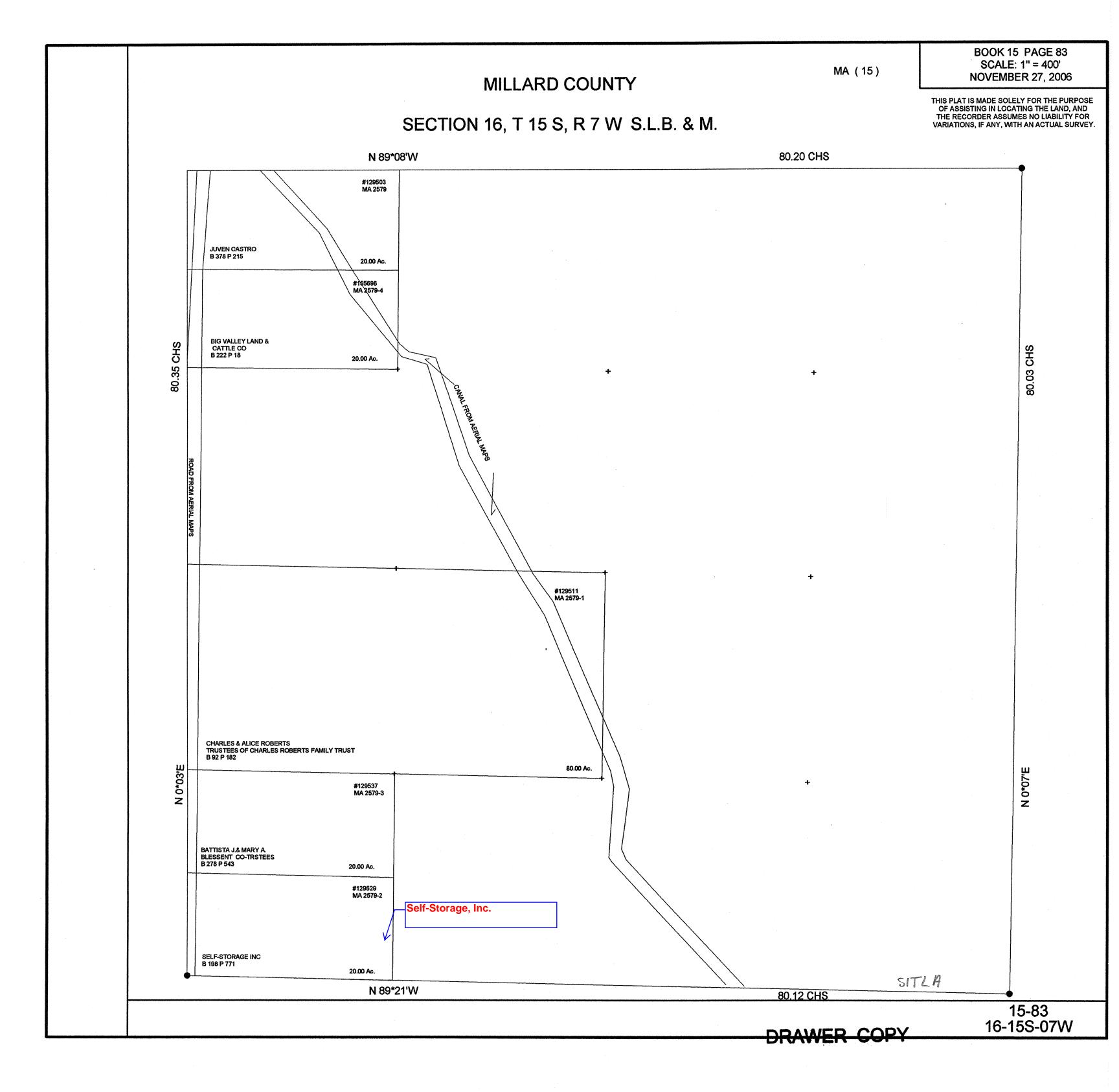
PREVIOUS REZONING BOUNDARY

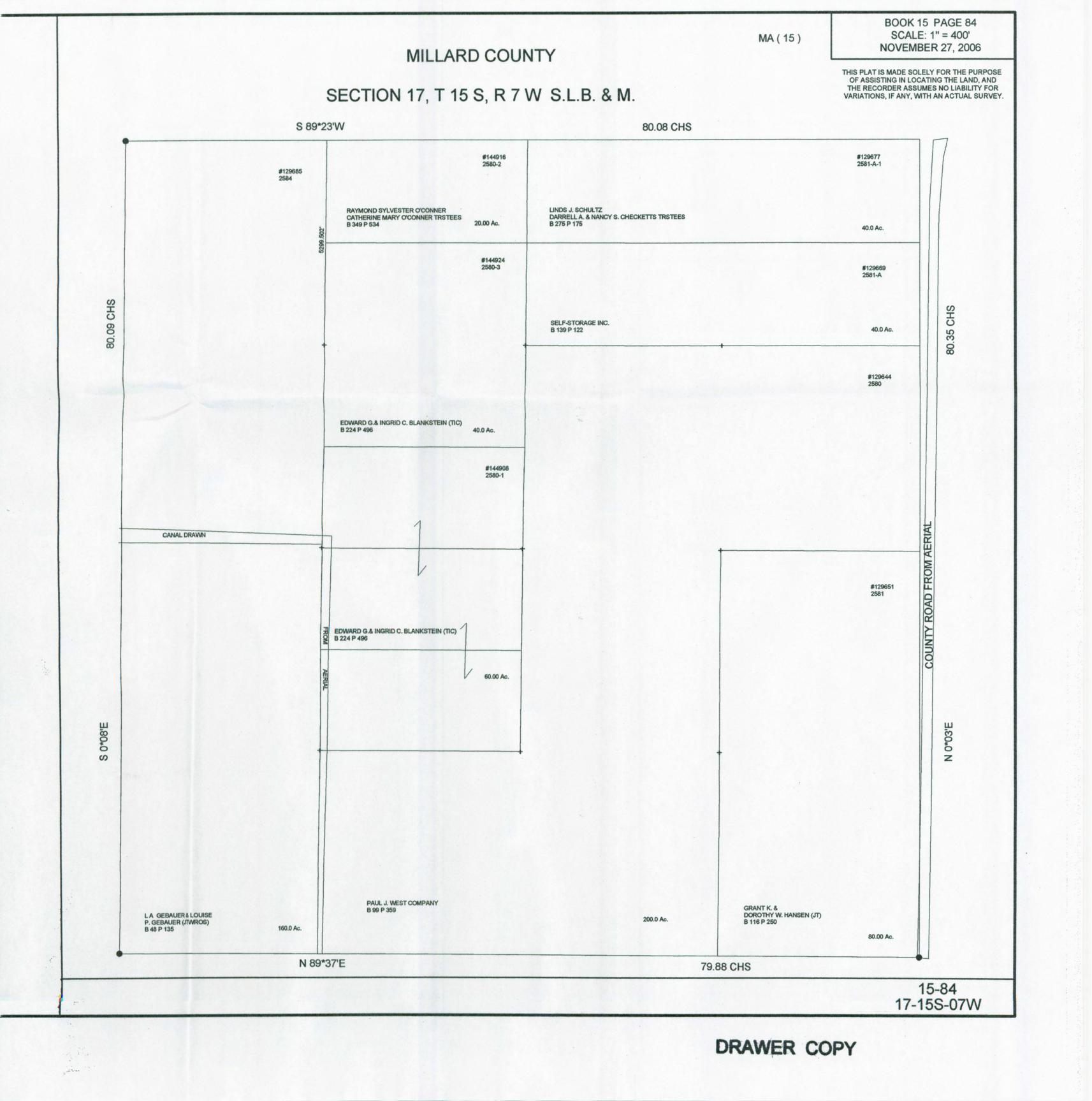


3165 E. MILLROCK DR, SUITE 300 HOLLADAY, UTAH 84121 PHONE: (801) 993-7001 Exhibit D

Plat Maps

(see attached)





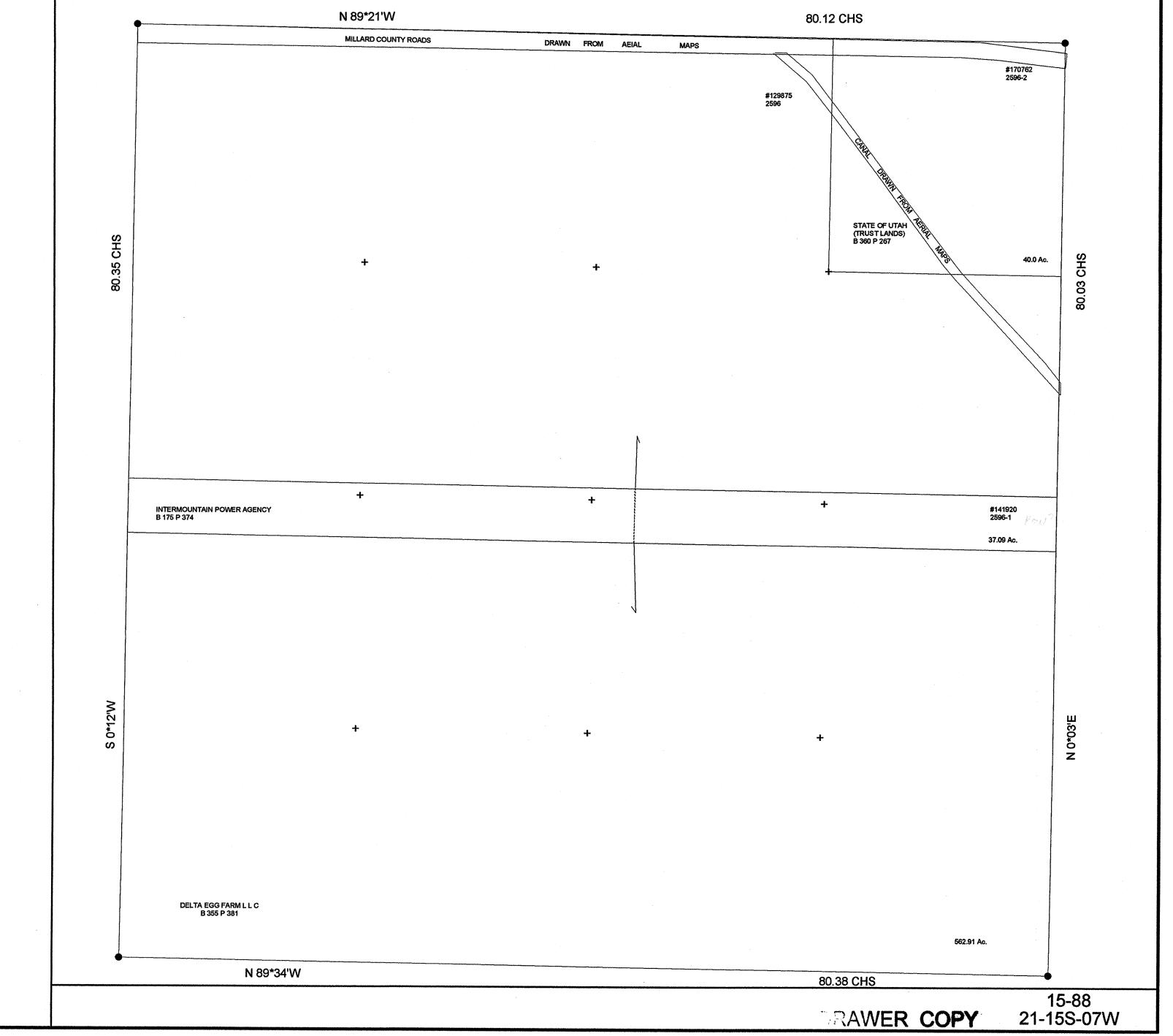
MA(15)

BOOK 15 PAGE 88 SCALE: 1" = 400' **DECEMBER 7, 2006**

MILLARD COUNTY

SECTION 21, T 15 S, R 7 W S.L.B. & M.

THIS PLAT IS MADE SOLELY FOR THE PURPOSE OF ASSISTING IN LOCATING THE LAND, AND THE RECORDER ASSUMES NO LIABILITY FOR VARIATIONS, IF ANY, WITH AN ACTUAL SURVEY.



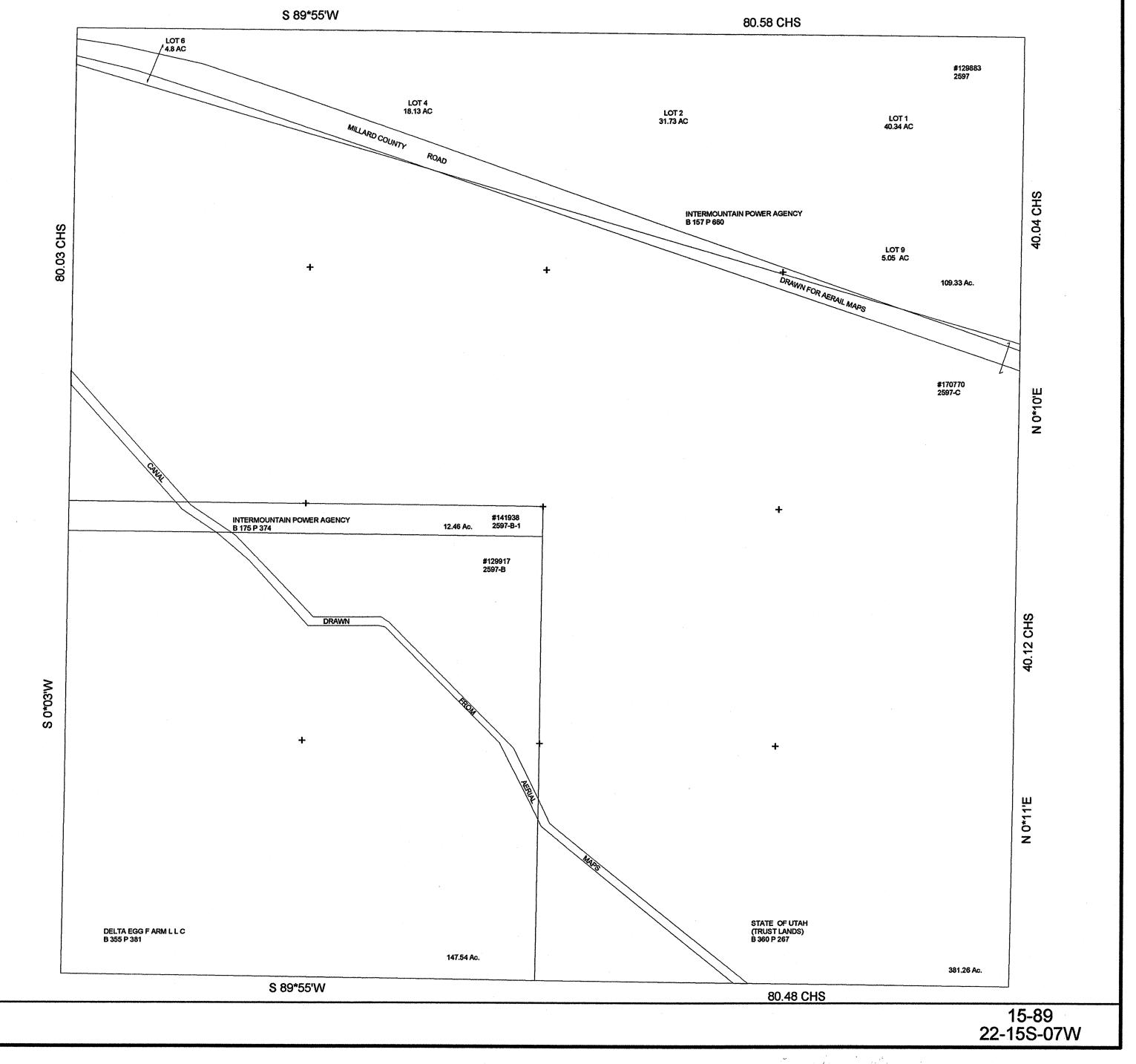
MILLARD COUNTY

SECTION 22, T 15 S, R 7 W S.L.B. & M.

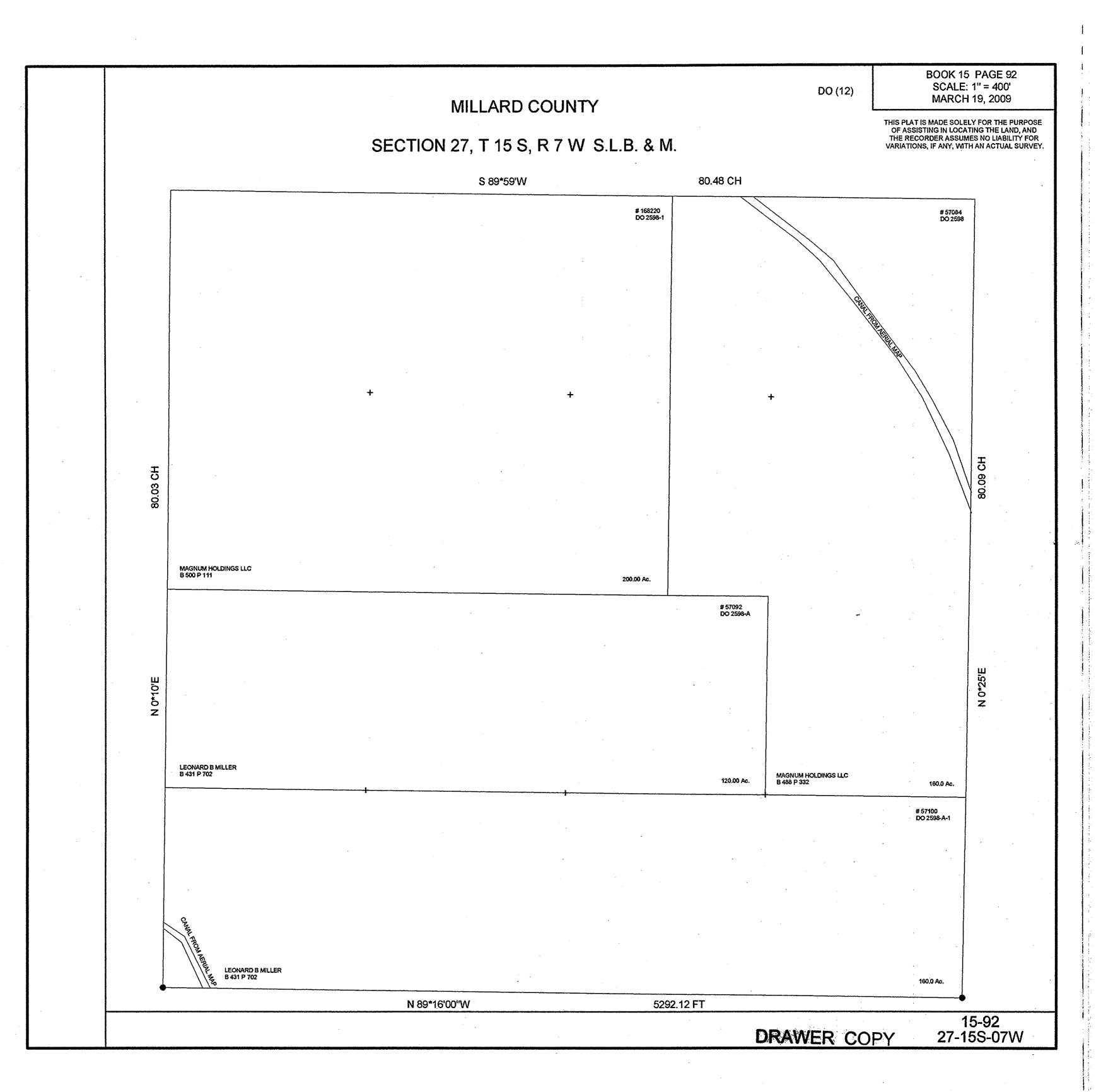
BOOK 15 PAGE 89 SCALE: 1" = 400' DECEMBER 8, 2006

MA(15)

THIS PLAT IS MADE SOLELY FOR THE PURPOSE OF ASSISTING IN LOCATING THE LAND, AND THE RECORDER ASSUMES NO LIABILITY FOR VARIATIONS, IF ANY, WITH AN ACTUAL SURVEY.



DRAWER COPY



TOWNSHIP 15 SOUTH RANGE 6 WEST OF THE SALT LAKE MERIDIAN, UTAH

FILLMORE FIELD OFFICE MILLARD COUNTY

11 40.18 10 40.43 9 40.67 8 40.92	8 41.18 7 41.45 6 41.73 5 42.00	8 42.15 7 42 16 6 42 18 5 42.19	8 42.21 7 42.23 6 42.25 5 42.3
6	5	4	3
7	8	9	10
151866	17	16	15
UADOT			
		43-66-0088 D∕C	
<i>U85382</i>	20	21	22
U85382 Sod Pr Per Apln 43-81			
-0024 All Min D/C			
30	29	28	27
5 39.99	1 39.56 2 39 59 3 39 63 4 39.66		
5 39.60			
6 39.72	Tr 38		
31	70	33	34
8 39.94	43 -66-0088		
	45-00-0000 AC	43-2001-0014	

SCALE in chains 10 5 0 10 20 30 60

11 42.34 10 42.33 9 42.31 8 37.04 .27 8 2.19 \bot 12 35.36 Tr 37 ____ 91.84-13 35.70 10 1.61 14 36.03 **43-66-0088 43 660087** 0/C 11_0.33 J2 1.01 J3 144 14_2.97 5 36.31 6 36.53 12 11 7 36.75 8 36.97 7 37.20 ⊨ -8 37.46 13 14 9 37.70 10 37.96 1 38.29 2 38.72 23 24 3 39.09 4 39.44 1 39.46 2 39.32 26 25 3 39.16 1 4 39.02 35 36 43-66-0088

STATUS OF PUBLIC DOMAIN LAND AND MINERAL TITLES

INDEX	то	SE	GRE	GATED TRACTS
RESURVEY			ORIG	SINAL SURVEY
TRACT NO	Т	R	SEC	SUBDIVISION
37	16S	6W	2	All
38	16S	6W	32	All

FOR ORDERS AFFECTING DISPOSAL OR USE OF UNIDENTIFIED LANDS WITHDRAWN FOR CLASSIFICATION, MINERALS, WATER AND/OR OTHER PUBLIC PURPOSES, REFER TO INDEX OF MISCELLANEOUS DOCUMENTS.

39**'**27**'**55"N 112**·**27**'**44"W

-Lat

Long

CURRENT TO <u>15 S</u> _____ **T** ____ P٧ 7-6-2009 6 W MTP, OG, GEO STM, R SOD

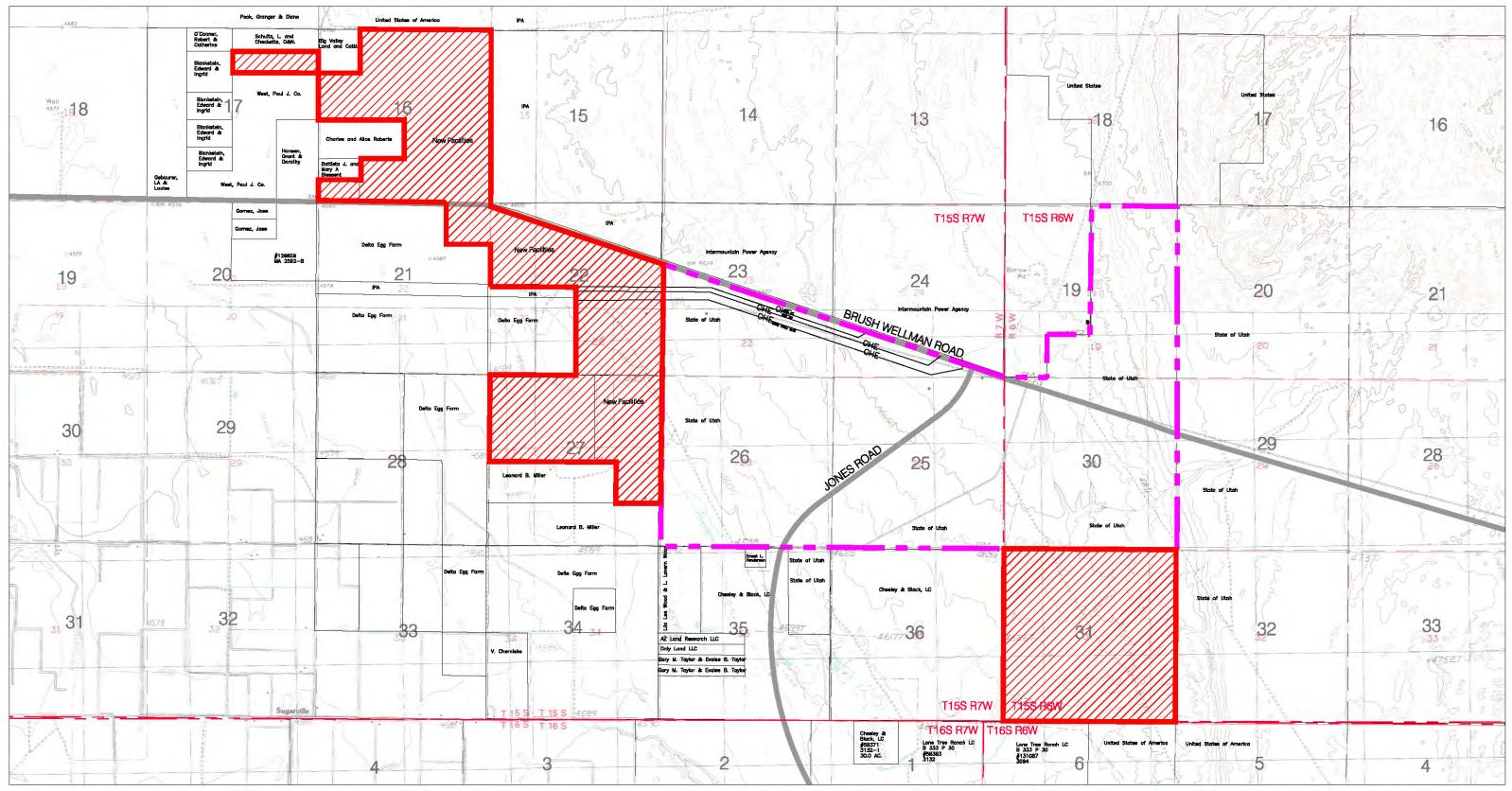
WARNING STATEMENT This plat is the Bureau's Record of Title, and should be used only as a graphic display of the township survey data. Rec-ords hereon do not reflect title changes which may have been effected by lateral movements of rivers or other bodies of water. Refer to the cadastral surveys for official survey information.

ar

Neighboring Landowners

The following is a list of names and the mailing addresses for owners of property within 1,000 feet from the outer boundaries of the subject property.


Landowner	T/R/S	Parcel ID #	Book and Page
Battista J. and Blessent, Mary	15S 7W S16	129537	B278 P543
		MA 2579-3	
Blankstein, Edward & Ingrid	15S 7W S17	144924	B224 P496
-		MA 2580-3	
Big Valley Land & Cattle Co	15S 7W S16	155698	B222 P18
		MA 2579-4	
Chesley & Black, LLC	15S 7W S36	141946	B480 P 567
273 W. 100 N.		MA 2650	
PO Box 98			
Delta, UT 84624			
Delta Egg Farm	15S 7W S21, 22, 28, 34	129875	B355 P381
9246 N. 4000		MA 2596	
Delta, UT 84624		57787	
Hansen, Grant & Dorothy	15S 7W S17	129651	B116 P250
		MA 2581	
Intermountain Power Authority	15S 7W S10, 15, 21, 22, 23, 24	2597; 2597-A;	
10653 S. River Front Parkway	15S 6W S19	2597-A-1; MA	
Suite 120		2578-C-1	
South Jordan, UT 84093			
Lone Tree Ranch LC	16S 7W S1	58383 - 3192	B333 P30
	16S 6W S6	131087-3094	B333 P30
Miller, Leonard B.	15S 7W S27	57092	B431 P702
626 W. 3650 S.		DO 2598-A	
Ogden, UT 84405		57100	B431 P702
		DO-2598-A-1	
O'Conner, Robert & Catherine	15S 7W S17	144916	B349 P534
		MA 2580-2	
Peck, Granger & Dianne	15S 7W S8	129552	B84 P175
		MA 2579-D	
Roberts, Charles & Alice	15S 7W S16	129511	B278 P175
		MA 2579-1	
Sall, Millard J. & Christina M.	15S 7W S20	129834	B50 P 307
		MA 2591-A-1	
Saxton, Blanche H.	15S 7W S28	57126	B135 P774
		2599-1	B194 P175
Schultz, L. and Checketts, D & N	15S 7W S17	129677	B275 P175
		MA 2581-A-1	
State of Utah	15S 7W S23, 25, 26	NA	NA
	15S 6W S29, 30, 32		
United States of America – BLM	15S 7W S9	NA	NA
	16S 6W S5, 6		
West, Paul J. Co.	15S 7W S17	129644	B99 P359
		MA 2580	



Magnum Heavy Industrial (HI) Rezoning - Exhibit E Neighboring Landowners within 1,000'



REZONING BOUNDARY = 1,960.35 ACRES

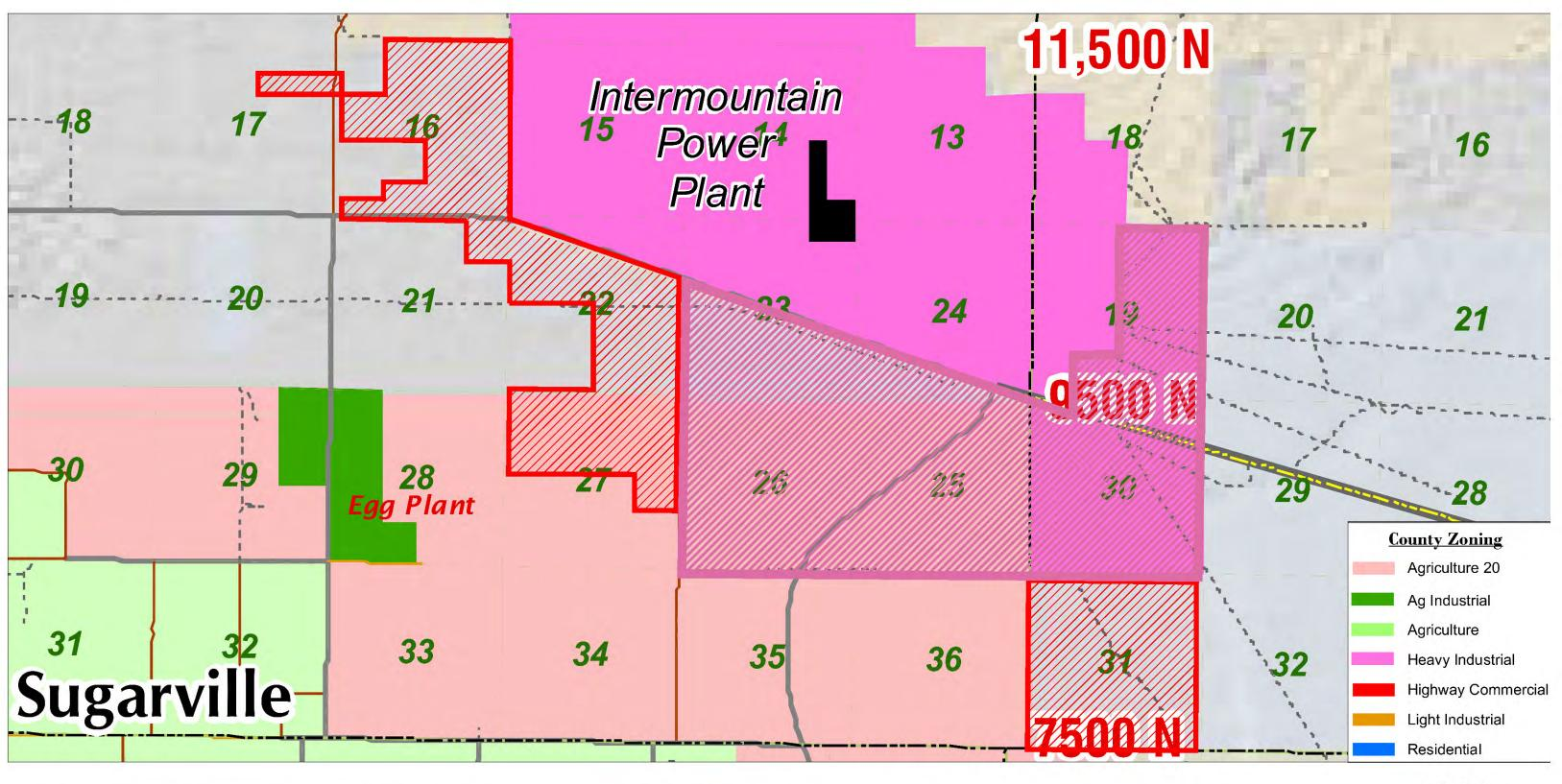


PREVIOUS REZONING BOUNDARY

SITE PLAN



3165 E. MILLROCK DR, SUITE 300 HOLLADAY, UTAH 84121 PHONE: (801) 993-7001



Magnum Heavy Industrial (HI) Rezoning - Exhibit F Existing Zoning



REZONING BOUNDARY

= 1,960.35 ACRES



CURRENT HI ZONING

SITE PLAN



3165 E. MILLROCK DR, SUITE 300 HOLLADAY, UTAH 84121 PHONE: (801) 993-7001